

Department of Environmental Affairs and Development Planning
Development Management (Region 3)
Steve.Kleinhans@westerncape.gov.za

Tel: +27 44 805 8600

Private Bag X6509, George, 6530

3<sup>rd</sup> Floor, Rentzburghof Building, 42 Courtenay Street, George

#### PER E-MAIL / MAIL

**REFERENCE:** 16/3/3/6/7/1/D1/17/0195/19

ENQUIRIES: Jessica Christie
DATE OF ISSUE: 31-JUL-2020

The Managing Director
THE HOME MARKET NPC
7 Upper Dickens Street

PORT ELIZABETH

6001

Attention: Mr Lance Del Monte Tel: 041 373 1843

Fax: 041 373 1838

E-mail: lance@mplan.co.za

Dear Sir

# PUBLIC PARTICIPATION PLAN FOR THE PROPOSED RETIREMENT VILLAGE AND SERVICE INFRASTRUCTURE ON ERF 103, 104 AND A PORTION OF ROTTERDAM STREET, WITTEDRIFT, BITOU MUNICIPAL AREA

- 1. The abovementioned document dated July 2020 and received by this Directorate via electronic mail on 10 July 2020, as well as this Directorate's correspondence dated 7 July 2020, refers.
- 2. This letter serves as an acknowledgment of receipt of the abovementioned document.
- 3. Due to the Nation-Wide COVID-19 Lockdown, officials from the Directorate Development Management (Region 3) have been working remotely during the lockdown period. Notwithstanding the limitations of the current situation, in the interest of service delivery during this period and within the available means, this Directorate has strived to maintain a certain level of service delivery.
- 4. In terms of the Directions<sup>[1]</sup> issued on 5 June 2020, the Competent Authority may be approached for an agreement as provided for in Regulation 41(2)(e) of the Environmental Impact Assessment Regulations, 2014 (as amended) to conduct a public participation process which is reasonable and fair.
- This Directorate has reviewed the proposed Public Participation Plan. It is understood that a public
  participation process will be conducted during a Pre-Application Process as well as once the
  application is submitted.

<sup>[1]</sup> On 27 March 2020 the National Government of South Africa implemented a Nation-Wide Lockdown to prevent and combat the spread of COVID-19. On 5 June 2020 the Minister of Environment, Forestry and Fisheries issued Directions in terms of Section 27(2) of the Disaster Management Act, Act No. 57 regarding measures to address, prevent and combat the spread of COVID-19 relating to National Environmental Management Permits and Licenses (Government Notice No. 650 of 5 June 2020 refers).

- 6. Considering the above, this Directorate **agrees** to the proposed actions to conduct a public participation process, <u>subject to the following stipulations</u>:
  - 6.1. Pre-Application Public Participation Process:

All interested and affected parties ("I&APs') including organs of state identified in the Public Participation plan, must be afforded an opportunity to comment on the Pre-application Basic Assessment Report ("Pre-App BAR"). The comment period on the Pre-App BAR must be at least 30-days.

**Note**: To ensure that every person is able to access the document, it is advised that a reasonable period (i.e. two to three calendar days) be provided from the date of notification before the 30-day commenting period on the Pre-App BAR commences.

6.2. Public Participation Process during the application process:

The public participation process ("PPP") during the application process must meet all the requirements of Regulation 41 of the EIA Regulations, 2014, including compliance with notification requirements set out in subregulation (2)(a), (b) and (c).

The content of the notices must inform the potential and registered interested and affected parties ("I&APs") of the relevant provisions of Government Notice No. 650 of 5 June 2020 and inform the I&AP that she/he must indicate:

- the preferred method of receiving notifications;
- the preference for receiving reports and other correspondence (i.e. digitally, downloading, hardcopy per mail etc.); and
- whether the I&AP is desirous to participate in the process but is unable due any disadvantage (i.e. related to the Nation-Wide Lockdown to prevent and combat the spread of COVID-19) and such a person has any specific needs/restrictions which must be considered.

You are reminded that a period of at least 30-days must be provided to all <u>potential</u> or registered interested and affected parties to submit comment on the Draft Basic Assessment Report ("Draft BAR") and EMPr.

Please note that the Draft BAR may only be circulated once you have submitted the Application Form and complied with all the requirements of Regulation 41.

Therefore, you must—

- (a) Pay the application fee and submit the Application Form. Prior to any Public Participation commencing, the EAP managing your application should allow for the 10-day acknowledgement period so that this Directorate can confirm that the application is in order.
- (b) Comply with Regulation 41 and allow any potential I&APs to also register. This may only be done once the application form has been submitted to the Competent Authority.
- (c) Comply with Regulation 42 open and maintain (update) the register of I&APs.
- (d) Make the Draft BAR available to all I&APs for a 30-day comment.

To ensure that every I&AP that is notified can reasonably access the document and have a 30-day comment period, the EAP must ensure that a reasonable period (i.e. three calendar days) be provided from the date of notification, before the 30-day commenting period on the Draft BAR commences.

**Note**: If, significant changes need to be made or significant new information has to be added to the Draft BAR, the applicant/EAP must notify the Department that an additional 50 days would be required for the submission of the BAR. The additional 50 days <u>must</u> include a minimum 30-day commenting period to allow registered I&APs to comment on the revised report/additional information.

#### General

- 7. This Department awaits the submission of the application for environmental authorisation and the Draft BAR. Please note that one (1) electronic copy and one (1) hardcopy of each document must be submitted to the Department for consideration.
- 8. In accordance with the Directions regarding measures to address, prevent and combat the spread of COVID-19 (Government Notice No. 650 of 5 June 2020) during Alert Level 3, all applications, reports and documents, which include all signatures and Annexures which are included as part of the application and subsequent reports, must be submitted via e-mail to the relevant official, with attached PDF versions of letters and reports. If the documents are too large to attach to an e-mail, the competent authority must be notified per e-mail and provided with an electronic link to such documents that is accessible by the relevant authority.
- 9. Please note that the activity may not commence prior to an environmental authorisation being granted by this Directorate.
- 10. This Directorate reserves the right to revise or withdraw initial comments or request further information from you based on any information received.

Yours faithfully

PIEAD OF COMPONENT:

**ËNVIRONMENTAL IMPACT MANAGEMENT SERVICES: REGION 3** 

DEPARTMENT OF ENVIRONMENTAL AFFAIRS AND DEVELOPMENT PLANNING

Ref: 16/3/3/6/7/1/D1/17/0195/19

Copied to: EAP: Ms. Ameesha Sanker E-mail: ameesha@sescc.net



#### **GEORGE**

TEL: +27 (0) 44 873 4923 FAX: +27 (0) 44 874 5953 EMAIL: info@sescc.net WEBSITE: www.sescc.net ADDRESS: 102 Merriman Street, George 6530 PO BOX: 9087, George , 6530

#### **CAPE TOWN**

TEL: +27 (0) 21 554 5195 FAX: +27 (0) 86 575 2869 EMAIL: betsy@sescc.net WEBSITE: www.sescc.net ADDRESS: Tableview, Cape Town, 7441 PO BOX: 443, Milnerton, 7435

# PUBLIC PARTICIPATION PLAN

# **FOR THE**

Proposed Construction of the 7 Oaks Retirement Village on Erf 103, 104 and a Portion of Rotterdam Street, Wittedrift, Bitou Local Municipality, Western Cape.



APPLICANT:	The Home Market NPC.
ENVIRONMENTAL	Sharples Environmental Services cc
CONSULTANT:	Ameesha Sanker
SES REFERENCE NUMBER:	8/BAR/PLT/H/6/20
DATE:	June 2020

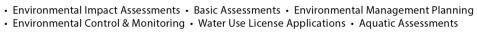


<sup>•</sup> Environmental Control & Monitoring • Water Use License Applications • Aquatic Assessments



# Contents

1.	Introduction	3
2.	Public Participation Plan	6
	Identified Interested and Affected Parties.	
4.	Conclusion	14
Lis	t of Figures.	
Figu	re 1: Locality of proposed development	3
	re 2: Proposed layout	
Fiai	ure 3: Identified neighbouring I&APs	9





## 1. Introduction

Sharples Environmental Services cc (SES) was appointed by The Home Market NPC as the independent Environmental Assessment Practitioner to conduct the Basic Assessment process for the proposed residential development (retirement village on Portion 103, 104 and a section Rotterdam Street, Wittedrift, Bitou Local Municipality.

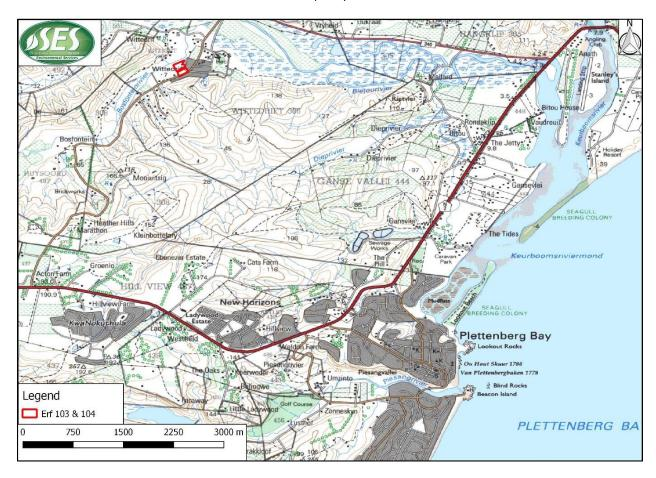
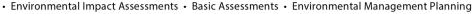


Figure 1: Locality of proposed development.

#### LOCATION DESCRIPTION

The proposed site will be located on the consolidated Erf 103, 104 and a portion of Rotterdam Street, that separates these two Erfs, centrally located within the settlement of Wittedrift, Bitou Local Municipality, Garden Route District Municipality.

The proposed site is classified as a Greenfield site as the proposed site is has not been developed, it is currently vacant, and has been transformed by anthropogenic activity including illegal dumping, footpaths, etc. Limited indigenous vegetation remains, however, to the North of Erf 103 the Bosfontein River channel has been identified, along with the Bosfontein Wetland habitat.



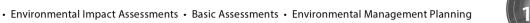
<sup>•</sup> Environmental Control & Monitoring • Water Use License Applications • Aquatic Assessments



#### **DESCRIPTION OF PROPOSED ACTIVITY**

The proposed development of Erf 103 and 104 with a portion of the Rotterdam Street reserve, requires the two erven and reserve portion to be consolidated into one Erf (this also includes the road reserve to be discarded). The consolidated area will then form the development site. The development of the retirement village will entail the following:

- 53 Retirement Units between 104 m2 and 124 m2 (Sectional title units)
- A community Centre with the following components:
  - Library
  - > Kitchen
  - Utility/storeroom
  - > Hair salon
  - ➤ Gym
  - Nurses Station
  - Office
  - > Wheelchair friendly toilet facilities
  - Fvents Hall
  - > Patio and braai
- An assisted living facility with the following components:
  - > Six en-suite bedrooms for those requiring assistance
  - Assisted living quarters
  - Office
  - Kitchen
  - Laundry
  - > Dining and lounge facility
  - Yard
- Open spaces:
  - > The preservation of the seven mature oak trees that are found on the southern border
  - The northern section of the consolidated erf adjacent to the Bosfontein River, this is a buffer area.





<sup>•</sup> Environmental Control & Monitoring • Water Use License Applications • Aquatic Assessments



Figure 2: Proposed layout.

<sup>•</sup> Environmental Control & Monitoring • Water Use License Applications • Aquatic Assessments



 $<sup>\</sup>bullet \ \, \text{Environmental Impact Assessments} \, \bullet \, \text{Basic Assessments} \, \bullet \, \text{Environmental Management Planning}$ 

# 2. Public Participation Plan

Activity in accordance with regulation 41(2)(a) to (d)	Requirements	Proposed
of the EIA Regulations	Requiements	Troposed
(a) fixing a notice board at a place conspicuous to and accessible by the public at the boundary, on the fence or along the corridor of—  (i) the site where the activity to which the application or proposed application relates is or is to be undertaken; and  (ii) any alternative site;  (b) giving written notice, in any of the manners provided for in section 47D of the Act, to—  (i) the occupiers of the site and, if the proponent or applicant is not the owner or person in control of the site on which the activity is to be undertaken, the owner or person in control of the site where the activity is or is to be undertaken and to any alternative site where the activity is or is to be undertaken;  (ii) owners, persons in control of, and occupiers of land adjacent to the site where the activity is or is to be undertaken and to any alternative site where the	Proponents/ applicants, EAPs, specialists and professionals, where relevant, must: - ensure that all reasonable measures are taken to identify potential I&APs for purposes of conducting public participation on the application; and - ensure that, as far as is reasonably possible, taking into account the specific aspects of the application- (a) information containing all relevant facts in respect of the application or proposed application is made available to potential I&APs and (b) participation by potential or registered I&APs has been facilitated in such a manner that all potential or registered I&APs are provided with a reasonable opportunity to comment on the application or proposed application.	<ul> <li>Notice boards fixed at the following locations:</li> <li>Proposed entrance located at the corner of Protea Street and Rotterdam Street.</li> <li>Corner of Kammassie Street and Main Road.</li> <li>An extensive I&amp;AP database has been compiled, which identifies affected adjacent landowners, authorities, organs of state and other affected parties.</li> <li>A summary of the means proposed to notify the various I&amp;APs has been included in the section below. These include email notification, direct telephonic calls, Whatsapp Broadcasts, site notices and advertisement.</li> </ul>
activity is to be undertaken; (iii) the municipal councillor of the ward in which the site and alternative site is situated and any organisation of ratepayers that represent the community in the area; (iv) the municipality which has jurisdiction in the area; (v) any organ of state having jurisdiction in respect of any aspect of the activity; and (vi) any other party as required by the competent authority;  (c) placing an advertisement in— (i) one local newspaper; or	In ensuring the above, applicants and EAPs, in addition to the methods contained in Chapter 6 of the EIA Regulations, or as part of reasonable alternative methods proposed in terms of regulation 41(2)(e) of the EIA Regulations, may make use of the following non-exhaustive list of methods: emails, websites, Zero Data Portals, Cloud Based Services, or similar platforms, direct telephone calls, virtual meetings, newspaper notices, radio advertisements, community representatives, distribution of notices at places that are accessible to potential I&APs.	An advertisement will be placed in the Knysna-Plett Herald.

(") (" : 10 11 11 1 : 1   1   1   1   1   1   1   1	1	
(ii) any official Gazette that is published specifically		
for the purpose of providing public notice of		
applications or other submissions made in terms of		
these		
Regulations;		
(d) placing an advertisement in at least one		
provincial newspaper or national newspaper, if the		
activity has or may have an impact that extends		
beyond the boundaries of the metropolitan or		
district municipality in which it is or will be		
undertaken: Provided that this paragraph need not		
be complied with if an advertisement has been		
placed in an official Gazette referred to in		
paragraph (c)(ii)		
(e) using reasonable alternative methods, as agreed		I&AP's who do not have access
to by the competent authority, in those instances		to email will be notified of the
where a person is desirous of but unable to		process via an sms or Whatsapp
participate in the process		medium if appropriate.
due to—		<ul> <li>Information containing all</li> </ul>
(i) illiteracy;		relevant facts in respect of the
(ii) disability; or		application or proposed
(ii) disability, of (iii) any other disadvantage		application will also be
(III) arry officer disdayarriage		circulated in this way if
		,
		appropriate.
		If we are made aware of any  Is A.D. with illiterative alice billings.
		I&AP with illiteracy, disability or
		other disadvantage we will
		engage with such I&AP to ensure
		their issues are noted.

#### **AVAILABILITY OF REPORTS FOR REVIEW & COMMENT**

All documents / reports with annexures will be uploaded onto the SES website for download, review and comment. The SEScc website is designed to be mobile friendly, allowing those with only mobile internet the availability to view the relevant reports. On request, reports will also be shared via bulk online sharing sites such as WeTransfer.



<sup>•</sup> Environmental Impact Assessments • Basic Assessments • Environmental Management Planning

<sup>•</sup> Environmental Control & Monitoring • Water Use License Applications • Aquatic Assessments

#### **PUBLIC INFORMATION MEETING**

Should the need arise for an information sharing session, a virtual meeting will be set up during which the EAP, Engineer, Client and any required specialist will present on the findings of the Impact Assessments. Participants will be given the opportunity to post questions to the presenters, which will be answered in a Q&A session. Any virtual meetings held will be recorded and made available to all registered I&AP's.



<sup>•</sup> Environmental Impact Assessments • Basic Assessments • Environmental Management Planning

<sup>•</sup> Environmental Control & Monitoring • Water Use License Applications • Aquatic Assessments

# 3. Identified Interested and Affected Parties.

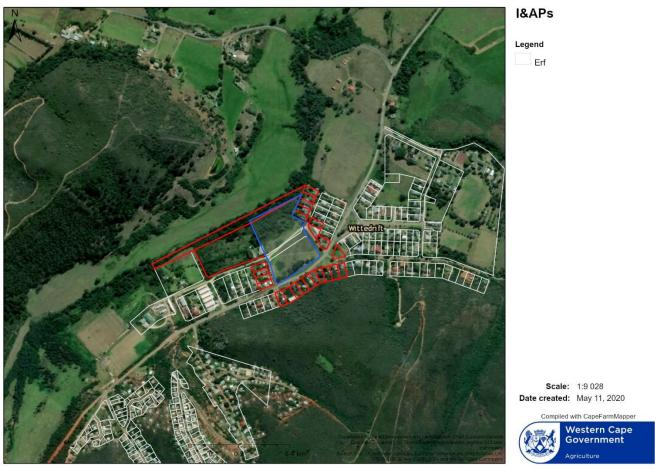


Figure 3: Identified neighbouring I&APs



<sup>•</sup> Environmental Impact Assessments • Basic Assessments • Environmental Management Planning

<sup>•</sup> Environmental Control & Monitoring • Water Use License Applications • Aquatic Assessments

#### **AUTHORITIES AND ORGANS OF STATE**

The following Authorities and Organs of State will be consulted during Public Participation:

AUTHORITY	CONTACT PERSON	MEANS OF NOTIFICATION
	STATE DEPARTMENTS	
Eskom: Land Development	Mr O Peters	Email notification with link to download documents
Breede-Gouritz Catchment Management Agency	Mr C Abrahams	Email notification with link to download documents
Western Cape Government: Department of Environmental Affairs and Development Planning - Development Management (Region 3)	Mr G Benjamin / Ms J Christie	Email notification with link to download documents
	Mr J Prodehl	Email notification with link to download documents
Western Cape Government: Department of Transport and Public Works	Ms GD Swanepoel	Email notification with link to download documents
	Mr S Carstens	Email notification with link to download documents
Western Cape Government: Department of Agriculture	Mr C van der Walt	Email notification with link to download documents
Heritage Western Cape	Mr A September	Email notification with link to download documents
ORGANS OF STATE		·
Canallatura	Mr C Fordham	Email notification with link to download documents
CapeNature	Megan Simons	Email notification with link to download documents
Garden Route District Municipality: Community Services	Ms N Viljoen	Email notification with link to download documents
Garden Route District Municipality: Roads	Mr J Daniels	Email notification with link to download documents
Bitou Municipality: Municipal Manager	Thabo Ndlovu	Email notification with link to download documents



<sup>•</sup> Environmental Impact Assessments • Basic Assessments • Environmental Management Planning

<sup>•</sup> Environmental Control & Monitoring • Water Use License Applications • Aquatic Assessments

Bitou Municipality: Community Services	Mr T Sompani	•	Email notification with link to
			download documents
Ward Councillor - Ward 7	Ms A Olivier	•	Email notification with link to
			download documents

## ADJACENT LANDOWNERS / OCCUPIERS AND INTERESTED AND AFFECTED PARTIES

The following Interested & Affected Parties will be notified during Public Participation:

The following improsion a fill the following improsion a fill the	CONTACT PERSON	MEANS OF NOTIFICATION
	INTERESTED AND AFFECTED PARTIES	
	Registered I&APs	
Wildlife and Environment Society of South Africa	Mr Steve Pettoiffe	Email notification with link to download documents
Plettenberg Bay Environmental Forum	Rudi Martin	Email notification with link to download documents
	Adjacent landowners / Occupiers	
Neighbouring landowners	Erf:97 SG Code:C03900110000009700000 SG Region: KNYSNA	Physical Letter drop of Background     Information Document and information on how to register.
Neighbouring landowner	Erf:98 SG Code:C03900110000009800000 SG Region: KNYSNA	All Covid-19 precautions will be undertaken during the letter drop, including sanitation of hands, wearing of
Neighbouring landowner	Erf:99 SG Code:C03900110000009900000 SG Region: KNYSNA	masks and social distancing.
Neighbouring landowner	Erf:100 SG Code:C03900110000010000000 SG Region: KNYSNA	
Neighbouring landowner	Erf:101 SG Code:C03900110000010100000 SG Region: KNYSNA	
Neighbouring landowner	Erf:92 SG Code:C03900110000009200000 SG Region: KNYSNA	



<sup>•</sup> Environmental Impact Assessments • Basic Assessments • Environmental Management Planning

<sup>•</sup> Environmental Control & Monitoring • Water Use License Applications • Aquatic Assessments

Neighbouring landowner	Erf:91 SG Code:C03900110000009100000
	SG Region: KNYSNA
Neighbouring landowner	Erf: 90
	SG Code:C03900110000009000000
	SG Region: KNYSNA
Neighbouring landowner	Erf:39
	SG Code: C03900110000003900000
	SG Region: KNYSNA
Neighbouring landowner	Erf:40
	SG Code:C03900110000004000000
	SG Region: KNYSNA
Neighbouring landowner	Erf:69
	SG Code:C03900110000006900000
	SG Region: KNYSNA
Neighbouring landowner	Erf: 70
	SG Code:C03900110000007000000
	SG Region: KNYSNA
Neighbouring landowner	Erf:71
	SG Code:C03900110000007100000
	SG Region: KNYSNA
Neighbouring landowner	Erf:72
	SG Code:C03900110000007200000
	SG Region: KNYSNA
Neighbouring landowner	Erf:73
	SG Code:C03900110000007300000
	SG Region: KNYSNA
Neighbouring landowner	Erf: 74
	SG Code:C03900110000007400000
	SG Region: KNYSNA
Neighbouring landowner	Erf:75
	SG Code:C03900110000007500000
	SG Region: KNYSNA

<sup>•</sup> Environmental Control & Monitoring • Water Use License Applications • Aquatic Assessments



<sup>•</sup> Environmental Impact Assessments • Basic Assessments • Environmental Management Planning

Neighbouring landowner	Erf: 76 SG Code:C03900110000007600000
	SG Region: KNYSNA
Neighbouring landowner	Erf: 77
	SG Code:C03900110000007700000
No imple a visio a lava da visa as	SG Region: KNYSNA
Neighbouring landowner	Erf:78 SG Code:C03900110000007800000
	SG Region: KNYSNA
Neighbouring landowner	Erf:108
	SG Code:C03900110000010800000
	SG Region: KNYSNA
Neighbouring landowner	Erf: 107
	SG Code:C03900110000010700000 SG Region: KNYSNA
Neighbouring landowner	Erf:106
Trong na de mile	SG Code:C03900110000010600000
	SG Region: KNYSNA
Neighbouring landowner	Erf:105
	SG Code:C03900110000010500000
<u> </u>	SG Region: KNYSNA
Neighbouring landowner	Erf:124
	SG Code:C03900110000012400000 SG Region: KNYSNA
Neighbouring landowner	Erf: RE/245
Trong national and a mile.	SG Code: C0390011000002450000
	SG Region: KNYSNA
Neighbouring landowner	ID: RE/245
	SG Code:C03900110000024500000
	SG Region: KNYSNA

<sup>•</sup> Environmental Control & Monitoring • Water Use License Applications • Aquatic Assessments



<sup>•</sup> Environmental Impact Assessments • Basic Assessments • Environmental Management Planning

## 4. Conclusion

SES confirms that all reasonable measures will be taken to identify potential I&APs for purposes of conducting the public participation on this application.

As far as is reasonably possible all information containing relevant facts in respect of this application will be made available to potential I&APs and participation by potential or registered I&APs will be facilitated in such a manner that all potential or registered I&APs will be provided with a reasonable opportunity to comment.

This public participation plan, once agreed with the competent authority, will be adhered to and any deviations, where relevant, will be identified and discussed with the authority.

