APPENDIX C: PHOTOGRAPHS

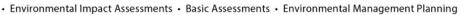
2020



Figure 1: Image of south-eastern portion of site.



Figure 2: Image of northern portion of site.










Figure 3: Image of north-western portion of site.



Figure 4: Portion 278, north of existing Sasol Garage.



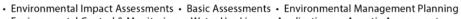




Figure 5: Western boundary of Portion 278, adjacent to the N2, heading toward the coastline.



<u>Figure 6: Western boundary of Portion 278 and 282, adjacent to the N2, heading toward George Central.</u>







<u> 2021</u>




Figure 7: Southern portion of Portion 278.



Figure 8: View from gravelled parking area on Portion 278.



Figure 9: Existing land use, equestrian purposes.









<u>Figure 10: Existing Sasol garage meets Portion 278, access to be utilized and maintained via the Sasol Garage.</u>

